

Prescribed burning implementation: using prescribed burning to mitigate the effects of wildfires

Dr Simon Heemstra, NSW Rural Fire Service

National Fire Fuels Science Webinar 20 May 2020

The practice of hazard reduction: what are the potentials and limitations?


Wildfires and Effects



Principle of Prescribed Burning

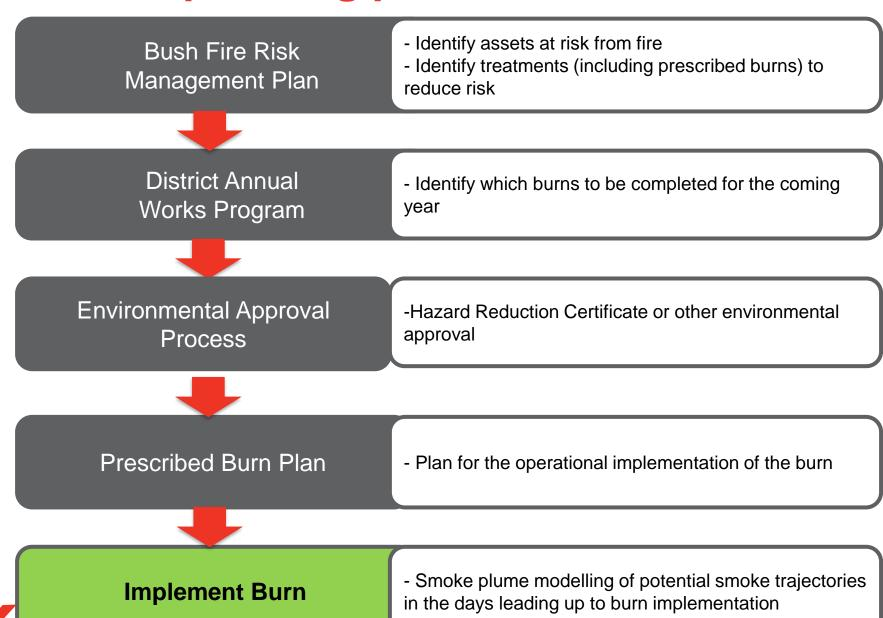
- Fuel reduction
 - Byrams equation:

Intensity = Heat output x Weight of fuel x Rate of Spread



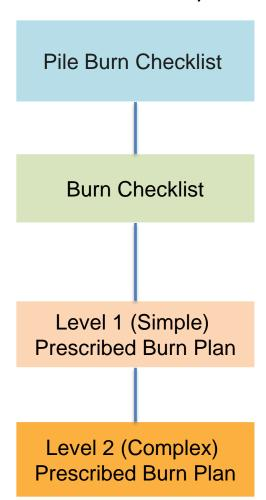


Current planning process workflow



Tactical Planning of Prescribed Burns

NSW has a hierarchy of burn plan types that match the complexity of the burn activity.



Brigade assisting a landowner conducting a pile burn. Checklist confirms environmental approval, notifications and weather.

Brigade assisting a landowner in conducting a broad area burn. Checklist confirms environmental approval, notifications and weather.

A prescribed burn generally < 1Ha Minor hazards and safety issues. No Sectors or Divisions. Map not required.

A larger burn activity requiring more complex planning and a map.

Hazard Reduction Certificate & Smoke

- Neighboring resident notification 50/200m
- Sensitive locations 100/1000m
- Traffic
- Tourism
- Power lines
- Bat Colonies
- No Burn Notices
- Code review

BUSH FIRE ENVIRONMENTAL ASSESSMENT CODE

for

New South Wales

February 2006



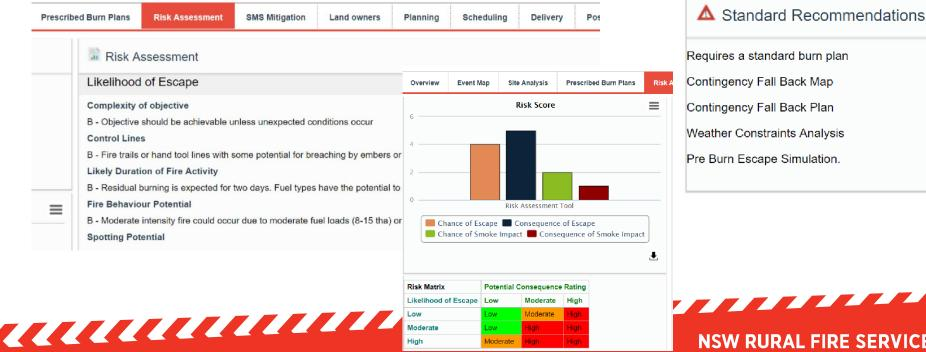
Draft Risk Assessment Tool

chance of escape

consequence of escape

Provides a comparative risk score and

recommendations



Overview **Event Map** Site Analysis A Standard Recommendations Requires a standard burn plan Weather Constraints Analysis

NSW RFS Smoke Plume Modelling

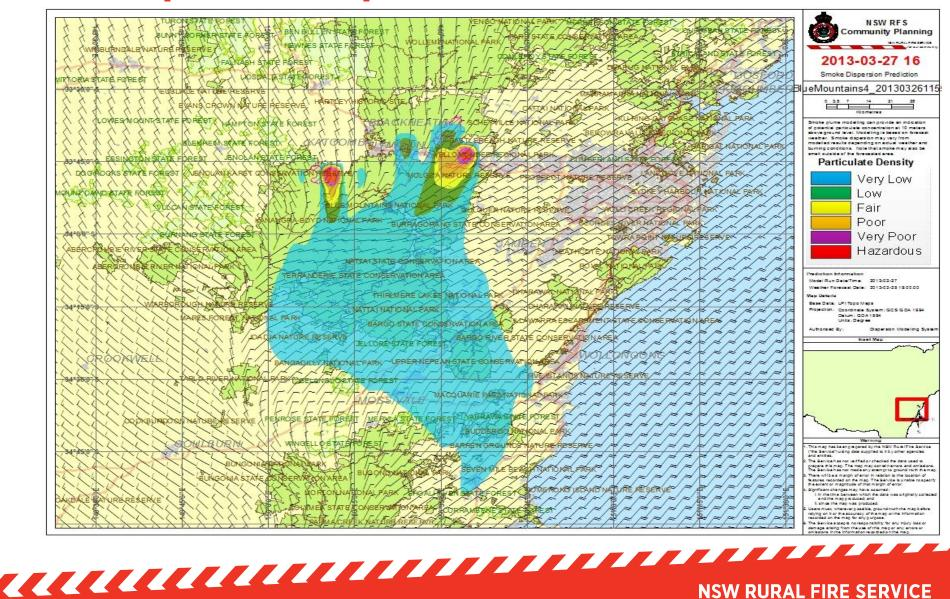
Why is the NSWRFS Smoke Modelling?

- Strategic Planning and analysis of potential impact.
- To assist prescribed burn planners inform communities and decisions.
- Available to all fire agencies in NSW





Example of Output

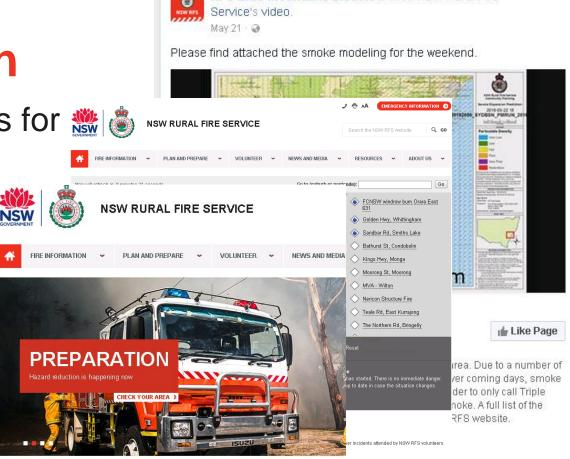


Communication

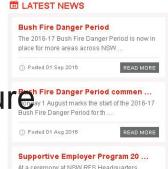
Statutory Obligations for *** (**) notification

- Public messaging
 - State
 - **District**
- Messaging forms
 - Traditional medial
 - Social media
 - RFS website

RFS app push notifications (future and 1 street Danger Period commen ... capability)



RFS Blue Mountains District shared NSW Rural Fire

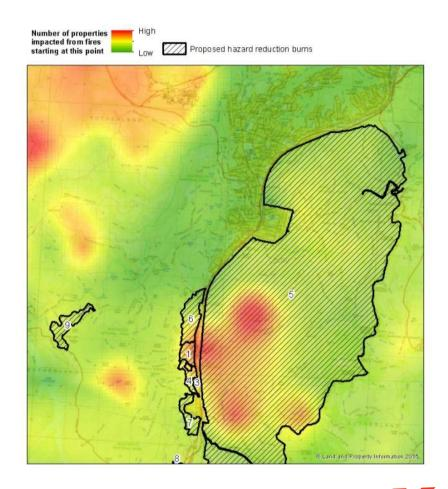




Smoke in your area could be from a hazard reduction, an important part of preparing for bush fires. You can check the location of these

Future tools for prioritising burning treatments

- Evidence based decision making
 - Quantification of risk reduction achieved
 - Prioritisation of works based on risk reduction



Risk to residential assets – Current and future risk including Hazard Reductions & **APZs** +50% reduction in risk **Relative Risk Within** 25-50% reduction in risk Lowest (0-20%) 10-25% reduction in risk

Low (20-40%)

High (60-80%)

Moderate (40-60%)

Highest (80-100%)

Minimal change in risk (+/-10%)

10-25% increase in risk 25-50% increase in risk

+50% increase in risk

Prescribed burning research

- Strategic Bush Fire Risk Modelling- Melbourne University
- Prescribed burning effectiveness University of Wollongong
- Prescribed burning windows now (Bureau of Meteorology) and future (University of Wollongong)
- Smoke Evaluation studies
 - Model Performance
 - Future Directions AQFx
- The Bushfire Risk Management Research Hub:
 - Dynamic mapping and analysis of fire regimes
 - Fuel, flammability and carbon dynamics
 - Emissions and air quality
 - Fire Regime Thresholds of Potential Concern for Threatened Biodiversity
 - Health and social benefits of Indigenous fire management
 - Optimization of cost-effective fire management

Questions

