

Darwin Centre for Bushfire Research (DCBR)

-1110 -111

our other



Charles Darwin University

2017

Darwin Centre for Bushfire Research

- Located at Charles Darwin University
- New three year agreement with CDU
- 2017 2020




NAFI

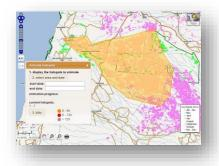
Map Viewer



Data analysis tools



Data query and visualisation tools



Training & Support





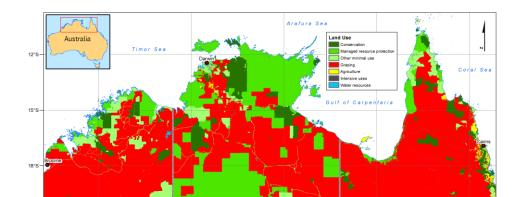
Bushfires and Natural Hazards CRC Building Community Resilience: Payments for Ecosystem Services

Indigenous engagement through the Aboriginal Research Practitioners Network





- Developing Governance Models
- Participatory Planning
- Preliminary Assessments of the value of PES



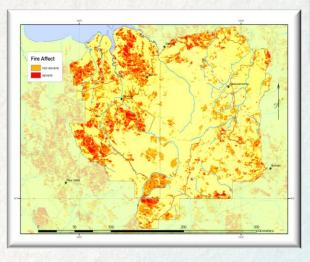




Methods Development

Living biomass sequestration

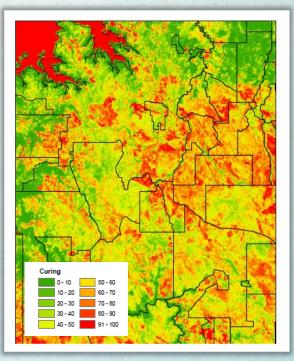
Fire Severity



Curing

Vegetation Fuel Mapping







Pindan

-Fieldwork undertaken in 2016

-Additional work required for seasonality of patchiness and combustion

-Good fuel accumulation relationships with time since last fire

-Map of area almost complete



Training

-North Australia Bushfire and Natural Hazard training CRC program

- Curing and fuel load field measurement training

-Fire behaviour simulations with Indigenous and Park Ranger staff in Northern Territory



DCBR Darwin Centre for Bushfire Research search Institute for Environment and Livelihoo Charles Darwin University Digital mapping tools & spatial information for fire management

Students

Kate Van Wezel - Remote indigenous women's involvement in fire management

Grigorijs Goldbergs -Biomass from LiDAR up to broad scale

Sun Jing - Fine scale operational urban burnt area mapping

